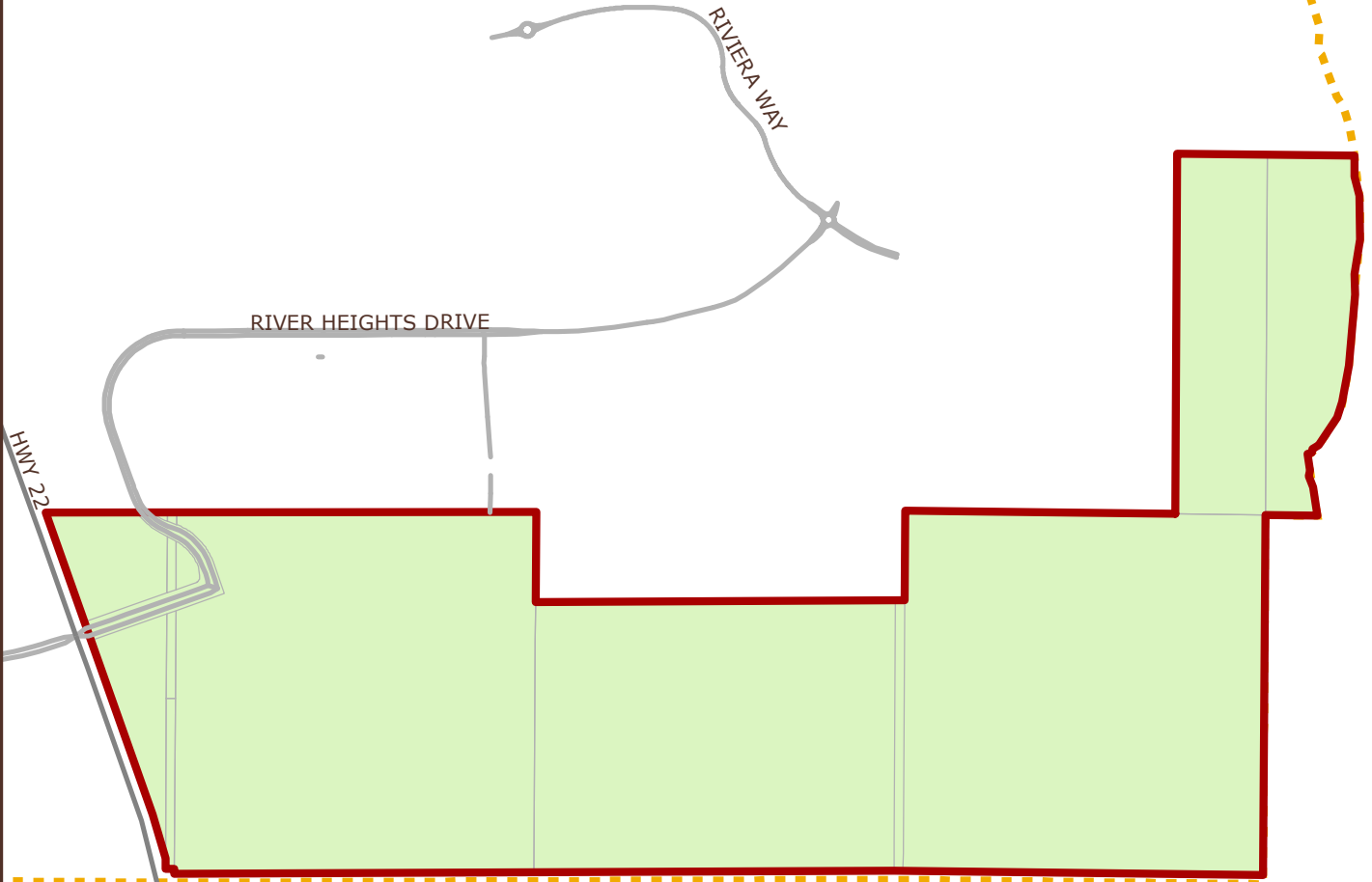





RIVER AVENUE

# Southbow Landing Unit Density

Community	Density Units/Acre	Density Units/Hectar	Policy Target Units/Acre
Southbow Landing (2016)	0	0	8.3 - 10.6



-  Gross Area
-  Net Area
-  Environmental Reserves
-  Excluded Parcels
-  Cochrane Boundary